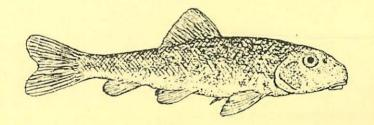
Curatorial Report Number 45

Aquatic
Fauna of the
Shubenacadie
Headwater
Lakes.
An Exercise
in Information
Retrieval

Nova Scotia Museum 1747 Summer St. Halifax, Nova Scotia, Canada B3H 3A6


By D.S.Davis March 1981



Curatorial Report Number 48

Aquatic Fauna of the Shubenacadie Headwater Lakes. An Exercise in Information Retrieval Nova Scotia Museum 1747 Summer St. Halifax, Nova Scotia, Canada B3H 3A6

By D.S.Davis March 1981



#### NOVA SCOTIA MUSEUM

#### Curatorial Reports

The Curatorial Reports of the Nova Scotia Museum contain information on the collections and the preliminary results of research projects carried out under the program of the museum. The reports may be cited in publications but their manuscript status should be clearly indicated.

#### Abstract

The catalogue of the zoological collections of the Nova Scotia Museum was searched to extract records of aquatic fauna recorded from the Shubenacadie headwater lakes watershed in Nova Scotia. Forty-nine species were recorded although collections had not been made at all of the lakes and streams in the watershed. The usefulness of miscellaneous fauna records and problems of information retrieval are discussed.

#### INTRODUCTION

The zoological collections of the Nova Scotia Museum were established in the late nineteenth century and have been developed to include representative lots of most species occurring in the province. In some phyla the collections have been further extended to show morphological variation and geographic distribution of species. Research programs have been important in the development of the most useful parts of the collection. This is particularly true for annelids, crustaceans, insects, molluscs, fishes, amphibians, reptiles and small mammals. Other components of the collection have been acquired through donations and incidental collections made as a by-product of research and educational programs carried out by museum staff and others.

Museums usually arrange their collections in systematic order. This practice is followed in the scientific collections of the Nova Scotia Museum. In zoology the collections are arranged systematically, stored either preserved in alcohol or dried. There are approximately 325,000 insects and 100,000 other animal specimens in the collection. In all groups, except insects and arachnids, the collections are catalogued. The manual cataloguing system contains information on the date and locality of collection, name of the collector, number of specimens, habitat and other information (Fig. 1). The insects and arachnids are arranged systematically in glass topped drawers and information is obtained only from the labels attached to each specimen, as is usual with this type of collection.

Such a systematic arrangement and cataloguing of zoological collections has been adequate for retrieval of information on individual species, or groups of species, for the purposes of identifying material brought into the museum by students and the general public, for education programs and for research. However, in recent years an additional use of these collections has been developing through growing interest in environmental protection and land use planning. Often there is a need to retrieve information in order to compile a picture of the fauna of a specific locality, often a particular lake, river system or coastal inlet.

To extract information from the catalogue and collection to meet this requirement is obviously a lengthy process. Up to the present time the computer cataloguing facility, financed by the National Inventory Program of the National Museums of Canada, has not been available for the cataloguing of scientific collections. This system could provide the required service. However, it was immediately necessary to provide some locality cross-referencing system to allow for better access to the information in the systematic catalogue. In view of this, a museum assistant, Janice LeBlanc, carefully went through the zoology accession books from 1803 to 1978 and put the records of animal species from specific localities onto a manual card system. Later, the information for 1979 was also included. The insects which were uncatalogued were not included on the locality file, but the system was extended to include the approximately 22,000 plant specimens in the Nova Scotia Museum herbarium.

The question remained as to whether or not the locality file would be useful as a tool for the compilation of fauna lists for specific localities. During 1980 some information was usefully retrieved through this catalogue. However, the preparation of a list of species for the Eastern Shore Seaside Parks System by persons not fully familiar with biological nomenclature and systematics revealed limitations in accuracy although the resulting list was of some use.

It was decided early in 1980 to carry out a test of the system in order to provide information for a management project and find the limitations of both the systematic cataloguing and locality filing systems for zoology collections.

# The Shubenacadie headwater lakes watershed

The proper management of watersheds is of particular concern to environmental protection agencies and to the general public. This concern is especially evident in those watersheds liable to be subjected to industrial and urban development. In a recent, unpublished study carried out by Anne Muecke as part of a degree in Environmental Planning at the Nova Scotia College of Art and Design, the problems of the Shubenacadie headwater lakes watershed, were examined. This watershed lies in the developing suburban area north of the cities of Halifax and Dartmouth and the town of Bedford-Sackville. The impact of urban development and the recreation and service needs of the growing urban community are of concern to residents of the area and to management agencies. A large amount of information on the waters of the Shubenacadie system has been provided in a series of reports prepared for the Shubenacadie-Stewiacke River Basin Board in 1978.

The Shubenacadie headwater lakes watershed is over 400 square kilometers in area and has more than 65 lakes. The streams all drain into Grand Lake which itself is the source of the Shubenacadie River (Fig. 4). The Shubenacadie joins Nine Mile River, Gays River and Stewiacke River as part of a major drainage system flowing into Minas Basin (Hydrometric area IDG). However, the southern end of the watershed lies within 4 km of the Atlantic coast (Bedford Basin). The underlying rocks are mainly late Cambrian and Ordovician slates, greywacke and schists belonging to the Goldenville and Halifax Formations, with granitic intrusions of carboniferous age. Sedimentary rocks of the carboniferous Windsor Group occur only in the northeast part of the watershed area. (Bujak and Donahoe, 1980). The area was subjected to glaciation, and till deposits including drumlins occur, particularly in the south and southwest part of the watershed. The geology provides for mainly acidic soils and as a result the water tends to be largely acidic (pH 5.3 to 7.0) but more alkaline conditions with pH above 7.0 are found in the waters flowing off the Windsor Group sedimentary rocks, to the north. The pH of Grand Lake is 6.6 at the outflow. Conditions in the lakes range from oligotrophic to eutrophic (Johnson, 1978). is some agricultural land in the northern part of the watershed but the vegetation cover is, in the main, mixed woodland and hardwood. (N. S. Dept. of Lands and Forests, 1977). During the middle of the last century construction of the Shubenacadie Canal created a connection between the Shubenacadie watershed and Dartmouth lakes, draining into the Atlantic Ocean. The connection may still exist at times of highwater at the south end of Lake Charles (Shubie Park) and may be re-opened by proposed renovation of the canal as a canoe route. This connection is important when considering certain aspects of the aquatic fauna.

# Notes on the aquatic fauna

All of the records listed were taken from the zoology locality file. They include 49 species from 18 localities. No attempt was made to extract information from the insect collection. The records for each locality are listed on pages seven to ten. The systematic list of species, pages 11 to 12 gives the full scientific name and common name, where known, as well as the localities where each was found. With one exception the species are all well known in Nova Scotia. The most numerous records were made as a result of specialized investigations of leeches, molluscs, fish and amphibians. Miscellaneous records accounted for only four species; Gordius sp., an unidentified cladoceran, Hyalella azteca and Chelydra serpentina.

The leech (Hirudinea) records all come from the specialized study carried out at the Museum by Paul McClung between 1972 and 1975. The results of this work have been made available (LeBlanc and McClung, 1979). In all, 19 species of leeches are known for Nova Scotia and of these, eight of the most common and widely distributed occur in the Shubenacadie headwater lakes. These leeches are all predatory or parasitic animals. The small, easily recognized species Helobdella stagnalis, (Fig. 2) for example, ranges quite widely in its feeding habits, from being predatory on small animals and feeding on carrion to sucking blood of vertebrates. The Medicinal leech, Macrobdella decora (Say) is a true blood sucker, often attaching itself to swimmers. It was not recorded from the collections made in the area by McClung but can be expected as it occurs in adjacent watersheds such as Dartmouth lakes and lower regions of the Shubenacadie watershed.

The records of Cladocera and the ubiquitous amphipod <a href="Hyalella azteca">Hyalella azteca</a>, are a poor indication of the diversity of species of crustacea possible in the Shubenacadie headwater lakes. There should also be many other species of Copepoda, Cladocera and Ostracoda, which are normally collected by dip net or plankton net, which were not used in past investigations.

The records of molluscs came mainly from research programs. Firstly, between 1946 and 1954 and again in 1962, collections of freshwater mussels were made in Nova Scotia and reported by Athearn and Clarke, 1962 and by Clarke and Meachem Rick, 1963. These collections provided the records of the five species listed in this report. Ten species are known for the Province of Nova Scotia. Grigg, 1972 included these records in a list of the freshwater mussel specimens held by the Nova Scotia Museum. Some additional records of the same species have been made since that time. The freshwater mussels are of considerable biological interest as their larvae (glochidia) are parasitic on freshwater fish species. Wiles, 1975 has reported studies on this aspect of their biology, carried out in part, in Grand Lake.

Studies of freshwater molluscs currently being undertaken at the Nova Scotia Museum provide most of the records of 11 snail species and two pea clam species. The results of these studies are not yet published. All species are common and widespread in Nova Scotia with one exception, the small ramshorn snail Menetus dilatatus Gould (Fig. 3).

This species was first listed for Nova Scotia by Robert Willis, 1863, but his record seems to have been largely overlooked. It is not, for example, mentioned in the catalogue of recent mollusca of Canada prepared by LaRocque, 1953. During recent molluscan studies M. dilatatus has also been recorded in the Gold River and St. Mary's River watersheds. These records are considered scientifically important as the species occurs nowhere else in Canada.

Practically all of the fish records come from the province-wide study of the distributions of freshwater fishes reported by Livingstone, 1951. Many of these specimens have now been transferred from the Nova Scotia Museum to the National Museum of Natural Sciences in Ottawa. Thirteen species were recorded from the Shubenacadie headwater lakes, but this number is likely quite low as various common sport species, such as trout, and small fish, such as sticklebacks are conspicuously absent from the list. Morantz (1970) has reported 22 species for the Shubenacadie River system. There are 37 species of freshwater fishes reported from Nova Scotia (Gilhen, 1974).

The amphibians are all common and widely distributed species. Many are only found in association with small bodies of water, such as ponds, used for breeding and development of the tadpoles. The only reptile record, the snapping turtle is mentioned for Fish Lake in a field trip report, but this species is probably common in lakes in the area.

# Future Work

As previously mentioned, the largest number of records of animals has come from investigations of specific groups. This means that other groups of animals that potentially can occur in the watershed are poorly dealt with. To acquire a more comprehensive census of the fauna, lakes should be subjected to the type of investigation carried out by Davis and Wilson (1979) of lakes in the Cape Breton Highlands National Park. In this case a short visit was made to each lake on one occasion in the summer to make an inventory of the macrosopic plants and animals. Inventories of this type for the lakes and ponds in the watershed would give a more comprehensive view of both fauna and flora that could be used as a basis for more detailed ecological studies that might be required. However, inventories of this type for the Shubenacadie headwater lakes are not planned at the present time.

Coupled to the development of the resource of information on fauna and flora held by the Nova Scotia Museum, is the problem of information retrieval. This particular study was partly carried out as an excercise in information retrieval. Although the zoology collections are catalogued and cross-referenced on a locality file, several problems were encountered which made retrieval difficult. Firstly, the locality file was based upon the accession book records and not on the systematic card catalogue. There are many typographic errors in the spelling of names of places and taxa which need to be corrected. Revisions or more complete identifications are made in the systematics file, but similar revisions have not been made to either the accession books or the locality file. The standardization of place names, normally taken from the gazetteer of Nova Scotia, has not been adhered to in any of the filing systems. The place names should be standardized

to the 1979 gazeteer which is in accordance with the place names on the 1:250,000 scale map of Nova Scotia published by the Province of Nova Scotia in 1979. This map provides 10 km<sup>2</sup> grid which is useful for locating places. The grid references for localities should be added to both the locality file and systematic catalogue.

With the present size of the collections at the Nova Scotia Museum, a manual search of the records is time consuming, but possible. As the records grow in number such a system will become unmanagable and unused. Systems for computer cataloguing of the scientific collections of the Nova Scotia Museum should be seriously investigated in order to provide a rapid information retrieval system. At present the slow response of the National Inventory Program of the National Museums, to the requirements of natural history collections has been very disappointing and for confident planning some alternative approaches would seem to be desirable. The cataloguing systems should have print-out equipment for the preparation of curatorial reports and distribution maps. At the present time basic information services of this kind are only possible through time-expensive work. With this facility the cataloguing of the insect collection could become feasible.

The provision of a computer cataloguing system would increase the usefulness of the scientific collections and allow staff to devote more time to research on the systematics and occurrence of the rocks, minerals, fossils and living plants and animals of Nova Scotia, and for the application of this growing resource of information to the educational objectives of the Nova Scotia Musuem.

# Acknowledgements

The author wishes to thank Anne Muecke for background information on the Shubenacadie headwater lakes, and Pat Hinch of the Nova Scotia Department of Environment for pH and other information. Staff of the Science Section of the Nova Scotia Museum made many helpful comments.

#### References

- Athearn, H.D. and Clarke, A.H., Jr. 1962. The freshwater mussels of Nova Scotia. Bulletin No. 183; 11-41, National Museum of Canada, Ottawa.
- Bujak, J. R. and Donohoe, H. V., Jr. 1980. Geological Highway Map of Nova Scotia. Atlantic Geoscience Society, Special Publication No. 1.
- Clarke, A. H., Jr. and Meachem Rick, A. 1963. Supplementary records of Unionacea from Nova Scotia with a discussion of the identity of Anodonta fragilis Lamarck. Bulletin No. 199, paper no. 2, 15-27. National Museum of Canada, Ottawa.

- Davis, D. S. and Wilson, A. 1979. Notes on the flora and fauna of six lakes in Cape Breton Highlands National Park, Curatorial Report No. 37. Nova Scotia Museum, Halifax, 41 pp.
- Gilhen, J. 1974. The fishes of Nova Scotia's lakes and streams. Nova Scotia Museum, Halifax. 49 pp.
- Grigg, U. 1972. Freshwater mussels in the Nova Scotia Museum collection, Curatorial Report No. 8, Nova Scotia Museum, Halifax. 18 pp.
- Johnson, P. 1978. Water quality of ten Shubenacadie headwater lakes: a preliminary assessment, Shubenacadie-Stewiacke River Basin Board, Technical Report No. 14. 132 pp.
- LaRocque, A. 1953. Catalogue of the recent mollusca of Canada. Bulletin No. 129. National Museum of Canada, Ottawa. 406 pp.
- LeBlanc, J. and McClung, R. P. 1979. Leech (Hirudinea) records for the Province of Nova Scotia. Curatorial Report No. 41, Nova Scotia Museum, Halifax, 27 pp.
- Livingstone, D. A. 1951. The freshwater fishes of Nova Scotia. Proc. N. S. Inst. Sci. 23(1): 1-90.
- Morantz, D. L. 1978. A review of existing information on the fisheries of the Shubenacadie-Stewiacke River Basin, Shubenacadie-Stewiacke River Basin Board, Technical Report No. 1. 58 pp.
- Wiles, M. 1975. The glochidia of certain Unionidae (Mollusca) in Nova Scotia and their fish hosts. Can. J. Zool. 53: 33-41.
- Willis, J. R. 1863. Nova Scotia shells. Privately published. Reprinted in Trans. N. S. Inst. Sci. VII (4): 419-428 (1890).

# Records of aquatic animals for individual lakes and streams

The records are taken from the locality reference card index which is itself based upon the zoology accession records. Full information on each species occurrence can be located in the systematic card index and in the field report books. Dates of collection, names of collectors, habitat description and other information are usually included. Full names and English names where available, for each species are given in the systematic list (pages 11 to 12). The number for each lake is plotted on the map (Fig. 4).

- 1. Barrett Lake,
  Hyalella azteca
  Amnicola limosa
  Helisoma campanulatum
  Gyraulus deflectus
  Musculium securis
- 2. Beaverbank Lake ("Beaverbank area") Ambystoma maculatum Hyla crucifer Rana sylvatica
- 3. Duck Pond

  Hyalella azteca

  Physa heterostropha

  Helisoma campanulatum

  Gyraulus deflectus

  Musculium securis
- 4. First Lake
  Ictalurus nebulosus
  Morone americanus
- Fish Lake (Oakfield) Erpobdella punctata Placobdella ornata Placobdella phalera Helobdella stagnalis Theromyzon tessulatum Cladocera unidentified Hyalella azteca Amnicola limosa Lyogyrus granum Campeloma decisum Lymnaea columella Physa heterostropha Helisoma campanulatum Helisoma anceps Gyraulus deflectus Ferrissia parallela

# 5. Fish Lake (Oakfield) continued

Musculium securis
Elliptio complanatus
Ictalurus nebulosus
Bufo americanus
Hyla crucifer
Rana catesbiana
Rana sylvatica
Chelydra serpentina

# 6. Grand Lake (Shubenacadie Lake)

Amnicola limosa Campeloma decisum Lymnaea catascopium Lymnaea columella Physa heterostropha Helisoma campanulatum Helisoma anceps Gyraulus deflectus Menetus dilatatus Musculium securis Anodonta cataracta Anodonta implicata Petromyzon marinus Salmo salar Chrosomus eos Rhinichthys atratulus Hyla crucifer Rana sylvatica

# 7. Kinsac Lake (Rawdon River outlet) Elliptio complanatus Lampsilis radiata Alasmidonta undulata

# 

# Lake Fletcher

Placobdella phalera Erpobdella punctata Helobdella stagnalis Amnicola limosa Lymnaea columella Physa heterostropha Helisoma anceps Ferrissia parallela

#### 10. Lake Thomas

Helobdella triserialis
Batracobdella picta
Mooreobdella fervida
Helobdella stagnalis
Erpobdella punctata
Placobdella phalera
Amnicola limosa
Lyogyrus granum
Physa heterostropha
Helisoma campanulatum
Helisoma anceps
Gyraulus deflectus
Menetus dilatatus
Ferrissia parallela
Ambystoma maculatum

#### ll. Lake William

Amnicola limosa
Lymnaea columella
Physa heterostropha
Gyraulus deflectus
Menetus dilatatus
Pisidium sp.
Elliptio complanatus
Anodonta cataracta
Anodonta implicata
Alasmidonta undulata
Osmerus mordax
Anguilla rostrata

#### 12. Miller Lake

Erpobdella punctata Ambystoma maculatum Bufo americanus Hyla crucifer Rana sylvatica

# 13. Powder Mill Lake (Also known as Fish Lake) Amnicola limosa

Helisoma campanulatum Musculium securis Elliptio complanatus Anodonta cataracta Anodonta implicata Alasmidonta undulata

# 14. Rocky Brook

Osmerus mordax

# 15. Rocky Lake

Amnicola limosa
Lymnaea columella
Physa heterostropha
Helisoma campanulatum
Helisoma anceps
Ferrissia parallela
Elliptio complanatus
Anodonta cataracta

# 16. Second Lake

Gordius sp.
Elliptio complanatus
Ictalurus nebulosus

#### 17. Shubenacadie River (between Grand Lake and Enfield)

Amnicola limosa
Musculium securis
Elliptio complanatus
Anodonta implicata
Alasmidonta undulata
Petromyzon marinus
Alosa pseudoharengus
Chrosomus eos
Couesius plumbeus
Notemigonus crysoleucas
Notropis cornutus
Catostomus commersoni

#### 18. Tucker Lake

Campeloma decisum Helisoma anceps Elliptio complanatus Rana catesbeiana

# Systematic list of aquatic animals recorded from the Shubenacadie headwater lakes watershed

Hematomorpha

Gordius sp.

Horsehair worm Second Lake

Hirudinea (Leeches)

Batracobdella picta (Verrill), Helobdella stagnalis (Linn.),

Helobdella triserialis (Blanchard),

Placobdella ornata (Verrill), Placobdella phalera (Graf),

Theromyzon tessulatum (O.F.Muller), Erpobdella punctata (Leidy),

Mooreobdella fervida (Verrill),

Crustacea (water fleas, amphipods)

Cladocera unidentified, Hyallela azteca (Saussure),

Mollusca-Gastropoda (Snails)

Campeloma decisum Say, Amnicola limosa Say,

Lyogyrus granum Say, Lymnaea catascopium, Lymnaea columella Say,

Physa heterostropha Say,

Helisoma campanulatum (Say)

Helisoma anceps (Menke),

Gyraulus deflectus (Say),

Menetus dilatatus Gould, Ferrissia parallela (Haldeman) Lake Thomas

Fish Lake, Lake Fletcher, Lake Thomas

(includes <u>H. papillata</u> Moore and <u>H. fusca</u> (Castle), Lake Thomas)

Fish Lake

Fish Lake, Lake Fletcher, Lake

Thomas

Fish Lake

Fish Lake, Lake Charles, Lake Fletcher,

Lake Thomas, Miller Lake

Lake Thomas

Fish Lake

Barrett Lake, Duck Pond, Fish Lake

Fish Lake, Grand Lake, Tucker Lake
Barrett Lake, Fish Lake, Grand Lake,
Lake Fletcher, Lake Thomas, Lake
Williams, Powder Mill Lake, Rocky
Lake, Shubenacadie River
Fish Lake, Lake Thomas

rish hake, hake moma

Grand Lake

Fish Lake, Grand Lake, Lake Fletcher, Lake Thomas, Lake William, Rocky Lake

Duck Pond, Fish Lake, Grand Lake, Lake Fletcher, Lake Thomas, Lake William, Rocky Lake

Barrett Lake, Duck Pond, Fish Lake, Grand Lake, Lake Thomas, Powder Mill Lake, Rocky Lake.

Fish Lake, Grand Lake, Lake Fletcher, Lake Thomas, Rocky Lake, Tucker Lake

Barrett Lake, Duck Pond, Fish Lake, Grand Lake, Lake Thomas, Lake William

Grand Lake, Lake Thomas, Lake William

Freshwater limpet, Fish Lake, Lake Fletcher, Lake Thomas, Rocky Lake.

#### Mollusca-Pelecypoda (Mussels and Pea clams)

Musculium securis Prime,

Pisidium sp., Elliptio complanatus (Solander),

Anodonta cataracta Say, Anodonta implicata Say,

Lampsilis radiata (Gmelin), Alasmidonta undulata (Say),

#### FISH

Petromyzon marinus Linnaeus,

Anguilla rostrata (Lesueur), Alosa pseudoharengus (Wilson), Salmo salar Linnaeus, Osmerus mordax (Mitchill),

Chrosomus eos Cope,

Couesius plumbeus (Agassic)
Notemigonus crysoleucas (Mitchill),
Notropis cornutus (Mitchill),
Rhinichthys atratulus (Herman),
Catostomus commersoni (Lacepede),
Ictalurus nebulosus (Lesueur),

Morone americana (Gmelin),

#### Amphibia

Ambystoma maculatum ,

Bufo americanus Holbrook

Hyla crucifer Weid,

Rana catesbeiana Shaw, Rana palustris LeConte, Rana sylvatica LeConte,

#### Reptilia

Chelydra serpentina (Linnaeus),

Barrett Lake, Duck Pond, Fish Lake, Grand Lake, Powder Mill Lake, Shubenacadie River

Lake William

Fish Lake, Kinsac Lake, Powder Mill Lake, Rocky Lake, Second Lake, Shubenacadie River, Tucker Lake

Grand Lake, Powder Mill Lake, Rocky Lake Grand Lake, Powder Mill Lake, Shubenacadie River

Kinsac Lake

Kinsac Lake, Powder Mill Lake, Shubenacadie River

Sea Lamprey, Grand Lake, Shubenacadie River

American eel, Lake William
Alewife, Shubenacadie River
Atlantic salmon, Grand Lake
Rainbow smelt, Lake William, Rock;
Brook

Northern redbelly dace, Grand Lake , Shubenacadie River

Lake Chub, Shubenacadie River
Golden shiner, Shubenacadie River
Common shiner, Shubenacadie River
Blacknose dace, Grand Lake
White sucker, Shubenacadie River
Brown bullhead, First Lake, Fish Lake,
Second Lake

White perch, First Lake.

Spotted Salamander, Beaverbank Lake,
Lake Thomas, Miller Lake
American Toad, Fish Lake, Grand Lake,
Lake Charles, Miller Lake
Spring Beaverbank Lake, Fish

Spring Peeper, Beaverbank Lake, Fish Lake, Grand Lake, Lake Charles, Miller Lake

Bullfrog, Fish Lake, Tucker Lake Pickerell frog, Lake Charles Woodfrog, Beaverbank Lake, Fish Lake, Grand Lake, Miller Lake

Snapping turtle, Fish Lake

8PECIES Menetus (Micromenetus) dilatatus (Gould) F. Planorbidae			NOVA SCOTIA MUSEUM ZOOLOGICAL COLLECTIONS		
MATERIAL Shells	DET. BY D.S. Davis	DET. BY D.S. Davis		CAT. NO. 1975 Z. 247.4	
NO. OF SPECIMENS 3	SEX			CHECKLIST NO.	
ASSOC. MATERIAL MATURITY			OLD CAT. NO.		
COLLECTOR P. Mc Clung	PRESERVATION Dry			IL-A-7	
LOCALITY Outlet of Lake Thomas, between Fletcher Lake and Lake Thomas, Halifax Co., N.S. 24-A-3  DEPTH/ALTITUDE					
LATITUDE 44° 49.0' N LONGITUDE	63° 37.0' W DA	TE 6 Aug. 19"			
COLL. METHOD by hand		ONDITIONS			
HABITAT Freshwater Lake, outlet, mucky, Shallow					
SUBSTRATE ON Stones	· · · · · · · · · · · · · · · · · · ·	FREQUI	ENCY		
FOOD/PREY ASSOCIATED FAUNA	HOS	T			
ABSOCIATED FAUNA					
	· · · · · · · · · · · · · · · · · · ·				
ASSOCIATED FLORA					
NOTES Collected alive,		PHOTO NO.			
		LOC, OF SPECIME			
	A RESIDENCE OF A SERVICE CO.				
		REFERENCES			

Fig. 1 Catalogue card used for zoological collections at the Nova Scotia Museum.

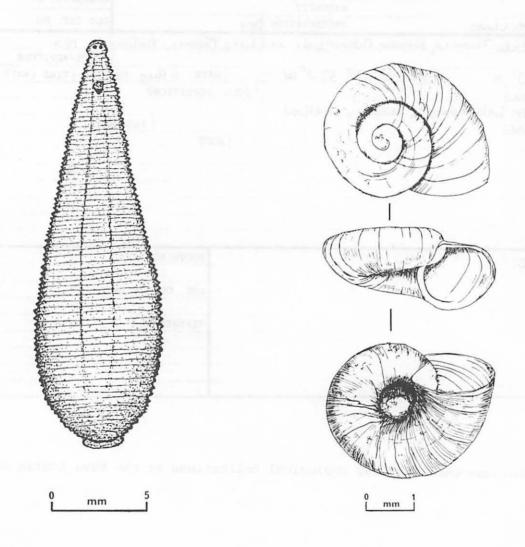


Fig. 2. <u>Helobdella stagnalis</u> (Linné) (drawing by R. P. McClung)

Fig. 3. Menetus dilatatus (Gould)
(drawings by D. S. Davis from photographs by A. Wilson)

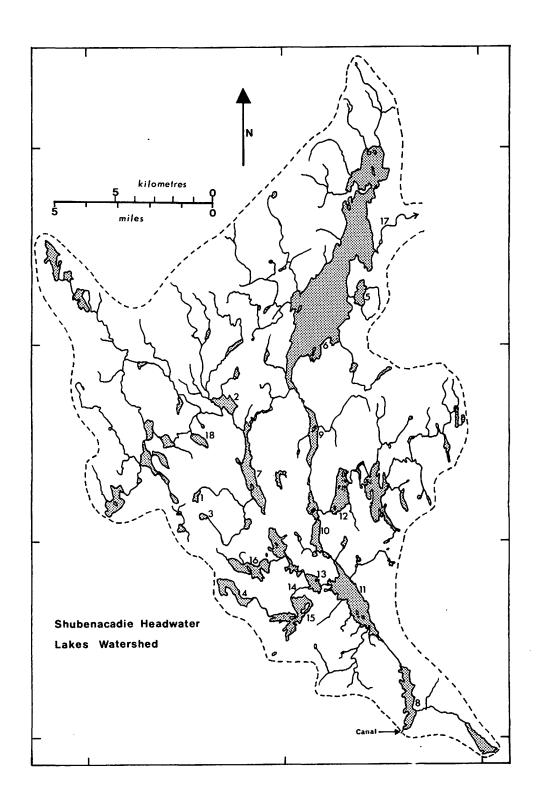


Fig. 4 Map of the Shubenacadie headwater lakes watershed, showing the streams and lakes from which zoological records are available. The numbers refer to the localities listed on pages seven to ten.